

## **GULF OF MAINE MAPPING INITIATIVE:**



Sara Ellis<sup>1</sup>, Thomas Noji<sup>2</sup>, Susan Snow-Cotter<sup>3</sup>, Brian Todd<sup>4</sup>, Page Valentine,<sup>5</sup> and Megan Tyrrell<sup>6</sup>

1Gulf of Maine Mapping Initiative, 2NOAA Fisheries, 3MA Coastal Zone Management, 4Geological Survey of Canada, 5US Geological Survey, 6Wells National Estuarine Research Reserve

#### **Gulf of Maine Mapping Initiative**



Approximately 20% of the Gulf of Maine has been mapped using multibeam sonar.

2006-2008 priority mapping areas: Platts Bank, Cashes Ledge, Casco Bay, Northern Georges Bank, Bay of Fundy

Credit: Simrad

The Gulf of Maine Mapping Initiative (GOMMI) is a partnership of government and NGOs in the US and Canada whose goal is to map the entire Gulf of Maine basin.

Maps of seafloor topography, geology, and habitat will help implement ecosystem-based management.

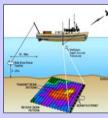
GOMMI's strategy is to coordinate ongoing mapping efforts, spearhead new projects in priority areas, and make data widely available to users and stakeholders.

For GOMMI to succeed, partnerships between government, academia, and the private sector; between researchers and managers; and between state/provincial and federal governments are essential.

### **Technology**

Advanced

Recent advances allow seafloor mapping on an unprecedented scale. Multibeam sonar systems image a wide band of seabed on a single pass of a survey vessel.




# **Products** Topography Credit: Geological Survey of Canada

Maps of seafloor topography and backscatter are derived from acoustic (multibeam) surveys. Maps of geology and benthic habitat are interpreted products, based on acoustic imagery combined with geological and biological samples, photos, and video collected during "groundtruthing" surveys.

#### **Diverse Habitats**

The composition of the seafloor (e.g., fine mud, sand, gravel, cobble, boulders) determines which animals live there.



Credits: US Geological Survey

#### Tools for Fisheries Research....

Maps of the seafloor are important tools for fisheries research, allowing scientists to study:

Linkages between species abundance, depth, and habitat

Recovery of closed areas

Distribution of invasive species, and

Effects of fishing gear on bottom habitat.

#### ...and Management

Benthic habitat maps help managers visualize the distribution, diversity and extent of marine communities under their jurisdiction. Maps can be used to guide many types of management decisions that can affect fisheries, e.g.,

Siting of

Closed fishing areas

Aquaculture leases

Oil and gas pipelines and transport

Fiber-optic cables

Alternative energy projects

Dredged material disposal, and

Sand and gravel mining

#### **Potential Benefits to Fishing Industry**

Maps of seafloor topography and habitat can be used to:


- Improve fishing efficiency
- Minimize gear impact on seafloor
- Reduce by-catch
- Reduce gear loss
- Minimize closed areas (e.g., regulate small-scale aggregations of cold-water corals rather than the entire area where they occur)

#### **Proof of concept: Improved fishing efficiency**

Multibeam mapping of scallop beds on German Bank by the Geological Survey of Canada helped improve fishing efficiency.

#### TRACKS BEFORE MAPPING









Credits: Geological Survey of Canada

ravel, and <u>rocky outcrops</u>

TRACKS AFTER MAPPING

After mapping, captains landed the same amount of scallops by dragging only 25% as much area. Savings of ~ 75% in towing time and distance led to lower costs for fuel and crew, reduced wear on fishing gear, and reduced impacts on habitat.

#### PARTNERS

State:

Gulf of Maine Council on the Marine Environment International

NOAA Fisheries, National Ocean Service, Office of Coast Survey,

Coastal Services Center, US Geological Survey, Geological Survey of Canada,

Fisheries and Oceans Canada, Canadian Hydrographic Survey MA Coastal Zone Management, ME Coastal Program, NH Coastal Program,

ME Dept of Marine Resources, MA Division of Marine Fisheries

Wells and Great Bay National Estuarine Research Reserves

Gulf of Maine Ocean Observing System, Gulf of Maine Census of Marine Life, Gulf of Maine Research Institute, Casco Bay Estuary Partnership Regional

UNH/NOAA Joint Hydrographic Center, Center for Coastal Ocean Mapping,

University of Maine, UNB Ocean Mapping Group Science Applications International Corporation, MA Fishermen's Partnership Industry: